

# DENDROCHRONOLOGICAL ANALYSIS OF OAK TIMBERS FROM 63 FORE STREET, TROWBRIDGE, WILTSHIRE, ENGLAND

# **Tree-Ring Services Report: BAFS/03/13**

**Dr Andy Moir** 



Tree-Ring Services Plough House, 49 High Street, Hungerford, Berkshire, RG17 0NE Email: enquiries@tree-ring.co.uk www.tree-ring.co.uk

# DENDROCHRONOLOGICAL ANALYSIS OF OAK TIMBERS FROM 63 FORE STREET, TROWBRIDGE, WILTSHIRE, ENGLAND

# **Dr Andy Moir**

# **Tree-Ring Services Report: BAFS/03/13**

#### SUMMARY

63 Fore Street lies on the north side of the street. In the rear range a remarkable complete 2-bay timber-frame building survives. Only roof timbers appear to survive in the front range, and these show signs of re-use. Unusually, the roof of the rear range has both a crown strut and queen-strut trusses. The roof is gabled and has in-line butt purlins and curved wind braces. The principal rafters do not diminish. Little of the wall-framing was evident, but most of the posts survive and these are jowled.

Eight of the eleven samples taken from 63 Fore Street are matched together to form a 135year site chronology which spans AD 1378 to AD 1512. A probably precise felling date in AD 1513, together with compatible felling-date ranges from four other timbers, provides good evidence to indicate that construction of the rear range occurred in AD 1513, or soon after.

Three samples from re-used principal rafters in the front range are also dated. The similarity of the timbers' dimensions, high cross-matching between all the series dated and the similarity of felling-date ranges between the rear and front range timbers suggest that the two ranges were originally built around the same time. While most of the front range timbers have been lost during later changes, this analysis indicates that it is likely that the timbers from the earlier front range were re-used in the current front range roof.

#### **KEYWORDS**

Dendrochronology, 16<sup>th</sup> Century, Timber-framed standing building, Wiltshire, Trowbridge.

#### © 2013 Tree-Ring Services. All rights reserved.

Individual dendrochronology reports should perhaps be considered interim reports which make available the results of specialist investigations in advance of possible further analysis and publication. Their conclusions may sometimes have to be modified in the light of information which was not available at the time of the investigation. Readers are requested to contact the author before citing this report in any publication. Reports may be ordered from the Tree-Ring Services website (<u>www.tree-ring.co.uk</u>).

INTRODUCTION	. 4
METHODOLOGY	. 7
RESULTS	11
INTERPRETATION	14
CONCLUSIONS	16
ACKNOWLEDGEMENTS	
ACKNOWLEDGEMENTS	16
REFERENCES	
REFERENCES	17
APPENDIX I: Approximated plan of 63 Fore Street	40
APPENDIX I: Approximated plan of 63 Fore Street	19
APPENDIX II: Raw ring-width data	20
APPENDIX III: Mean ring-width data	22

# Figures

Figure 1: Area location map	. 5
Figure 2: Site location map	
Figure 3: Plot of site chronologies TROWB-FS (blue) and BROMHAM from	
Bayntun Chapel - Bromham - Wiltshire (black), which cross-match together	
with a <i>t</i> -value of 10.1	13
Figure 4: Bar diagram showing the date interpretations for the series dated from	
63 Fore Street	14

# Tables

Table 1: Cross-matching between 8 series from 63 Fore Street, which form the s	ite
chronology TROWB-FS	12
Table 2: Dating evidence for site chronology TROWB-FS against reference	
chronologies	13
Table 3: Summary of dendrochronological analysis	15

# Photos

hoto 1: Front range of 63 Fore Street - south aspect	6
hoto 2: Roof truss of the rear range of 63 Fore Street	
hoto 3: Extraction of a core in progress	7
hoto 4: An example of the tree-ring series revealed through the sanding of core	s
	. 7
hoto 5: Cores BAFS01 (bottom), BAFS02 (top right) & BAFS03 (top left)	11
hoto 6: Cores BAFS04 (left) & BAFS05 (right)	11
hoto 7: Cores BAFS06 (left) & BAFS07 (right)	11
hoto 8: Core BAFS08	11
hoto 9: Core BAFS09	12
hoto 10: Cores BAFS10 (left) & BAFS11 (right)	12

# INTRODUCTION

There is an increasing interest in Britain's past as evinced by such television programmes as "Time Team" and "The House Detectives", which both promote and respond to this interest. More and more people wish to know precisely when ancient buildings were constructed in order to better understand the history of the land in which we live. However, although there is some ability to date a building on stylistic grounds, a precise date is rarely known except when there is a date-stone or documentary evidence.

The advent of dendrochronology (tree-ring dating) is changing this scenario, at least for buildings with timbers containing sufficient rings for analysis. The science is simple in concept. The width of a tree's growth rings varies from year to year, so that each series of years has a unique pattern of narrow and wide rings. We now know in detail the pattern of rings shown by oak trees in England for at least the last 2000 years, and there is some work in progress on other species. Small cores of wood taken from the structural timbers of a building show the pattern of rings laid down during the lifetime of the trees from which the timbers were cut. If this pattern is then compared with "master chronologies" it is often possible to identify the felling date of the trees with astonishing accuracy. Where bark is present, it is possible to give a precise year, sometimes even the season of the year. We know that oak for building was almost always used "green", (unseasoned, not having been felled and prepared until required), so construction dates can be determined in which we can place considerable confidence.

# **Recording Timber-Framed Buildings**

National trends in building activity inevitably conceal regional differences that can only be explained by detailed local studies. The Royal Commission on the Historical Monuments of England (RCHME) has analysed 53 medieval buildings in Kent (Pearson 1994). Hampshire County Council has analysed well over 100 buildings in the county (Roberts 2003). These projects utilize the specific dates provided by tree-ring analysis to refine the typological and stylistic dating of buildings.

Harris (1978) provides a useful introduction to the study of timber-framed buildings, while Brunskill (2000) details the study of vernacular architecture. Alcock's (1996) glossary provides illustrative drawings which are particularly useful in facilitating the naming of timbers in a building.

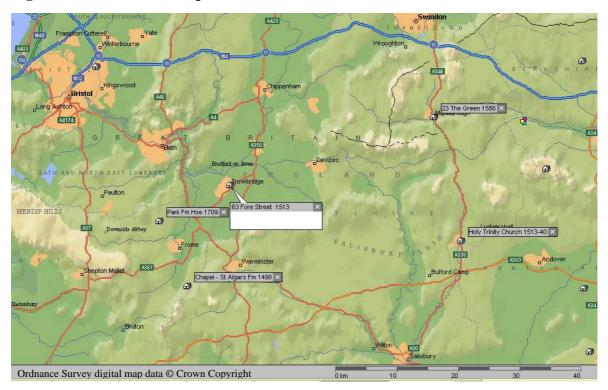
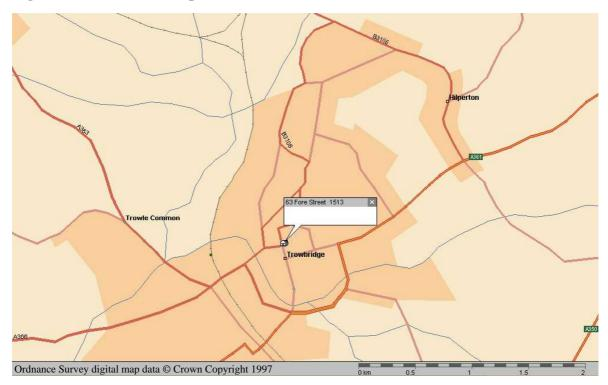


Figure 1: Area location map

**Figure 2: Site location map** 



# 63 Fore Street (NGR: ST 8556 5807).

There are a number of timber framed houses in Trowbridge which have been re fronted in a later style as previous generations wanted up to date dwellings and if there was not sufficiently money to rebuild completely, then a new front kept up appearances. Number 63 Fore Street lies on the north side of the street and is a medieval building with a front

© 2013 Tree-Ring Services. All rights reserved. Not for commercial use, or unauthorised publication/distribution.

#### Dendrochronological Report: 63 Fore Street, Trowbridge, Wiltshire

built in 1789 (Rogers 1984). In the rear range a remarkable complete 2-bay timber-frame building survives. Only roof timbers appear to survive in the front range, and these show signs of re-use.

Unusually, the roof of the rear range has both a crown strut and queen-strut trusses. The roof is gabled and has in-line butt purlins and curved wind braces. The principal rafters do not diminish. Little of the wall-framing was evident, but most of the posts survive and these are jowled.



Photo 2: Front range of 63 Fore Street - south aspect

Photo 1: Roof truss of the rear range of 63 Fore Street

#### **Objective of the Analysis**

The main objective of this analysis was to provide dendrochronological evidence to date the primary phase of construction.

#### **Dendrochronological Assessment**

63 Fore Street was visited on the 8<sup>th</sup> March 2013 and the timbers assessed for their potential use in dendrochronological study. Oak timbers with more than 50 rings, traces of sapwood or bark, and accessibility were the main considerations. The timbers of the rear range were remarkably complete above tiebeam level and sufficient suitable timbers were identified for sampling to proceed. Only roof timbers appear to have survived in the front range, but empty mortises indicate that the principal rafters have been re-used. Nevertheless, these principal rafters contained sufficient rings for analysis and it was requested that an attempt was made to date them also.

# METHODOLOGY

Methods employed by Tree-Ring Services in general are those described in English Heritage guidelines (Hillam 1998). Part 2 of the Guidelines is designed for large projects in conjunction with other specialist disciplines and is not applicable to the type of privately commissioned dendrochronological analysis generally conducted by Tree-Ring Services and is therefore not used. Details of the methods employed for the analysis of this building are described below.

# **Sampling and Preparation**



Photo 3: Extraction of a core in progress

Whenever possible, timbers with more than 50 annual growth rings are selected for sampling. This is necessary to provide a pattern of rings of sufficient length to be unique to the period of time when the parent tree was growing. Timbers are sampled using purpose-made 12mm and 15mm diameter corers attached to an electric drill. Sampling is located as discreetly as possible in what appear to be original timbers and is orientated in the most suitable direction to maximize the numbers of rings for subsequent analysis. Extracted core samples are immediately taped and glued onto wooden laths on site and then labelled, ready for subsequent analysis.

Tree-ring series are revealed through sanding with progressively finer grits to a 600 abrasive grit finish to produce results suitable for measuring, see **Photo 4**. When required, for example where bands of narrow rings occur, further preparation is performed manually. Where requested, extraction holes are "made good", employing pine dowelling, wood-glue, sawdust and wood stains to restore the timbers to their original appearance.



Photo 4: An example of the tree-ring series revealed through the sanding of cores

# Measuring and Cross-matching

Tree-ring series are measured under a  $\times 20$  stereo microscope to an accuracy of 0.01mm using a microcomputer-based travelling stage. All samples are measured from the centremost ring to the outermost. Samples considered unsuitable for dating purposes are then rejected. These include samples with disturbed ring series which cannot be measured due to knots or bands of extremely narrow rings, and those samples with fewer than 40 rings.

Samples of fewer than 50 rings are sometimes rejected from dendrochronological analysis because their ring patterns may not be unique (Hillam *et al.* 1987). Although this is certainly true of all ring series of fewer than 30 rings, which should not be used in dating (Mills 1988), samples with 30 to 50 rings may be dated in some circumstances (Hillam 1998). Because samples taken by Tree-Ring Services are often from listed structures, it has been felt wise to maximize the recorded amount of data, and series of 40–50 rings are included in analysis and considered for dating, usually when they match well with a

number of other series. Samples are measured twice and the two sets of measurements cross-matched and plotted visually as a check. Where series match satisfactorily they are averaged and the resulting series are used in subsequent analysis. Series containing fewer than 50 rings are suffixed '-S', and series from managed trees '-M' to help indicate that additional caution must be exercised in dating.

Cross-correlation algorithms are then employed to search for the positions where tree-ring series correlate and therefore possibly match. All statistical correlations are reported as *t*-values derived from the original CROS73 algorithm (Baillie and Pilcher 1973). A value of 3.5 or over is usually indicative of a good match as it represents the value of *t* which should occur by chance only once in every 1000 mismatches (Baillie 1982), and the higher the *t*-value the closer to congruency in the cross-matching. However, due to the remaining small risk of high *t*-values being produced by chance, all indicated correlations are further checked to ensure that corroborative high results are obtained at the same relative position against a range of independent tree-ring series. Visual comparisons of series are also employed to support or reject possible cross-matches and serve as a means of identifying measuring errors.

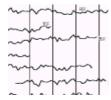
# **Timber Groups**



A further element of the tree-ring analysis of buildings and archaeological assemblages is the grouping of timbers within the sampled material. Inspection of *in situ* timbers may indicate that samples derive from a common timber, while common arrangements of anatomical features (knots & branching) may also indicate that samples are derived from a single tree.

Tree-ring analysis is used to support suggestions of same-tree groups between samples based on a combination of information. Timbers derived from the same tree are generally expected to have *t*-values over 10, although lower *t*-values may be produced when different radii measured from the same tree are compared. Tree-ring series producing *t*-values of 10 or above are examined to identify same-tree groups. Good comparisons of visual matching, growth rates, short and longer-term growth patterns, are combined with pith information, sapwood boundaries, bark and anatomical anomalies, to help decide whether timbers are likely to come from the same tree. Where timbers are assessed as deriving from the same tree, to avoid bias the series are averaged to produce a single tree-ring series before inclusion in the final site chronology, but inevitably some same-tree samples go undetected by dendrochronology.

# **Chronology Building and Cross-dating**

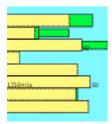


The process of cross-matching compares all tree-ring series against one another and those found to cross-match satisfactorily together are combined to create an average series. The site mean(s) and individual ring series which remain unmatched with the site mean are then tested against a range of established reference series (reference chronologies). Significant *t*-values replicated against a range of series at the same

position with satisfactory visual matching are similarly used to establish cross-matches with reference chronologies. Where cross-matching is established against dated reference chronologies, calendar dates can be assigned to the site series. The dates of the first and last rings of dated series are produced as date spans. These dates should not be confused with felling dates.

#### Dendrochronological Report: 63 Fore Street, Trowbridge, Wiltshire


#### **Felling Dates**



Series dated by the cross-dating process provide calendar year dates for the final tree-ring present in the measured timber sample. The interpretation of these dates then relies upon the nature of the final rings in the series. Where bark survives intact on a sample a felling date is given as the date of the last ring measured on the tree-ring series. Based on the completeness of the final ring it is sometimes even possible to distinguish between spring, summer or winter fellings, corresponding to

approximately March to May, June to September and October to February, respectively. Where timbers were felled in either spring or summer and the final ring is incomplete and therefore not measured, allowance has to be made for the one-year discrepancy between the end of a measured series and the actual year of felling.

#### Sapwood Estimates



Where bark is missing from oak samples, as long as either sapwood or the heartwood/sapwood boundary have been identified, an estimated felling-date range can be calculated using the maximum and minimum number of sapwood rings that were likely to have been present. Sapwood estimates have varied over time with different data sets, geographical location and researchers. A general trend identified is that the number of

sapwood rings in oak decreases from north to south and from west to east across Europe.

However, simply not enough is yet understood about sapwood variations and the mechanisms responsible for them. A generally accepted sapwood estimate of between 10 and 55 rings for British and Irish oaks (at 95% confidence) was given in 1987 (Hillam *et al.* 1987). Analysis of the increased data set available ten years later indicates a range of 10 to 46 rings to be more appropriate for England (Tyers 1998). Currently, as research in areas improves, sapwood estimates are refined and new estimates applied. Therefore, when dendrochronological dates are produced, the reference to the sapwood estimate used in its calculation should always follow.

This report applies a sapwood estimate of a minimum of 9 and maximum of 41 annual rings, which means that 19 out of every 20 trees examined is expected have between 9 and 41 sapwood rings. This sapwood estimate is currently applied to most of the south-east region and has been arrived at by Oxford Dendrochronology Laboratory (Haddon-Reece *et al.* 1990, Miles 1997). Felling-date ranges have been calculated by adding the sapwood estimate of minimum and maximum missing rings to the date of the heartwood/sapwood boundary. Felling-date ranges have been refined by the presence of surviving sapwood where appropriate, see **Table 3**. Where samples ending in heartwood were dated, "felled after dates" have been calculated by adding the minimum expected number of missing sapwood rings to the samples' final ring dates. These dates represent the earliest probable felling dates. However, the actual felling date of a tree may be decades later due to an unknown number of missing heartwood rings.

#### Dendrochronological Report: 63 Fore Street, Trowbridge, Wiltshire

#### **Felling Groups**



It is common to find that timbers used in the construction or repair of smaller buildings, or identifiable parts of larger buildings, date into groups whose felling dates occur within a narrow range of years. These groups are called associated fellings. Where they are identified the average heartwood/sapwood boundary of the component timbers is used to calculate an overall estimated period of felling. Close location

association and a short (21 years at most) range of heartwood-sapwood boundary dates are normally used to define these groups. The estimates do not assume that trees within a group were felled at the same time. However, evidence published by the Nottingham University Tree-Ring Dating Laboratory indicates that the range estimate encompasses the possible different individual felling dates (English Heritage 2001). Where bark is present within a group of timbers and other evidence does not dispute the date, it is assumed that all the trees within a felling group were felled in the same year.

#### **Date of Construction**



It is vitally important to understand that dendrochronological analysis provides dates for when trees were felled and not necessarily when their timbers were used. Green or freshly felled wood is, however, far easier to work and it is standard practice to assume that medieval timbers were felled as required and used green (Rackham 1990, Miles 1997). However, the use of previously felled timbers in vernacular construction

was not uncommon, with short-term stockpiling of usually not more than 1 to 2 years (Miles 1997), and the use of leftovers or re-used timbers may certainly give rise to differences between felling dates and the date of construction where samples are analysed in isolation. A number of samples having a close range of felling dates are required from different elements of a building either to strongly indicate a single date of construction or to identify separate phases of construction.

#### **Tree-Ring Services - Methods and Criteria**



Tree-ring analysis and graphics are achieved via a dendrochronological programme suite developed by Ian Tyers of Sheffield University (Tyers 1999). Location maps are produced using *Microsoft AutoRoute Express GB 98 Auto Street Navigator*, which uses Ordnance Survey digital map data © Crown Copyright 1997. Alcock's (1996) timber-framed building nomenclature has been adopted throughout to facilitate regional comparisons.

For the analysis of a building an initial assessment is conducted with the owner and recommendations in line with English Heritage guidelines on sampling strategies made, (i.e., that a minimum of 8 to 10 samples are obtained per building or per phase). However, the final decision concerning the number of samples taken for analysis rests with the individuals who commission the analysis. It is generally beyond the scope of an analysis to describe a building in detail or to undertake the production of detailed drawings. Without the benefit of other specialist disciplines there is always the danger that re-used timbers may be inadvertently selected, and the conclusions presented in a report may be modified in the light of subsequent work.

# RESULTS

A total of eleven core samples were taken from 63 Fore Street on the 8<sup>th</sup> March 2013. Eight were sampled from the rear range and three re-used principal rafters in the front range were also sampled. The main timber trusses were labelled from 1A in the south-west corner to 6C in the north-east corner. Sampling locations are indicated on a sketch plan of the building (see **Appendix I**) and the locations of cores taken are also shown in the photographs below.





Photo 5: Cores BAFS01 (bottom), BAFS02 (top right) & BAFS03 (top left)

Photo 6: Cores BAFS04 (left) & BAFS05 (right)



Photo 7: Cores BAFS06 (left) & BAFS07 (right)



Photo 8: Core BAFS08



#### Photo 9: Core BAFS09

Photo 10: Cores BAFS10 (left) & BAFS11 (right)

All eleven samples were confirmed as oak (*Quercus* spp). Three samples BAFS01, BAFS03 and BAFS06 were taken from where the sapwood was complete. However, the outermost ring of sample BAFS03 and the outer most 4 mm of sample BAFS06, broke off during coring. Sample BAFS02 contained only 30 rings and therefore this sample was rejected from further analysis at this stage.

Ten series were of sufficient length to be considered for cross-matching. Eight series were found to match together (see **Table 1**); these series were combined to form a 135-year site chronology named TROWB-FS.

# Table 1: Cross-matching between 8 series from 63 Fore Street, which form the site chronology TROWB-FS

Filenames	Start date	End date	BAFS05	BAFS06	BAFS07	BAFS08	BAFS09	BAFS10	BAFS11
BAFS03	AD1415	AD1512	-	7.04	4.15	4.88	5.74	5.47	3.08
BAFS05	AD1414	AD1492		-	4.32	-	-	3.60	3.09
BAFS06	AD1414	AD1505			-	7.56	8.15	4.34	3.43
BAFS07	AD1390	AD1493				5.25	-	4.16	-
BAFS08	AD1378	AD1484					5.44	5.19	3.20
BAFS09	AD1412	AD1496						4.69	-
BAFS10	AD1403	AD1494							5.94
BAFS11	AD1413	AD1475							

KEY: - = t-values less than 3.00.  $\setminus = overlap < 30$  years.

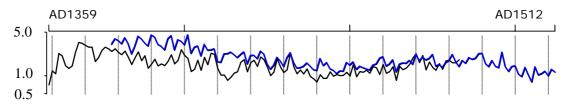
This site chronology was found to produce consistently high *t*-values against reference chronologies (**Table 2**) and to visually cross-match (**Figure 3**), with the first ring of the series at AD 1378 and the final ring of the series at AD 1512.

TROWB-FS dated AD 1378 TO AD 1512											
File	Start Date	End Date	t-value	Overlap (yr.)	Reference chronology						
SOMERST29	AD1095	AD2011	11.63	135	Somerset County Chronology (Author, unpublished)						
BROMHAM	AD1359	AD1483	10.12	106	Bayntun Chapel - Bromham - Wiltshire (Howard <i>et al.</i> 2008)						
SENG18	AD1028	AD1591	9.67	135	Southern England Update of (Bridge 1988)						
MUCHLNEY	AD1148	AD1498	9.23	121	Muchelney Abbey - Muchelney - Somerset (Bridge 2002)						
CAPEL-TE	AD1366	AD1571	8.47	135	Temple Elfande - Capel - Surrey (Moir 2003a)						
NWDGT-NX	AD1396	AD1524	8.45	117	St Peters Church - Newdigate - Surrey (Moir 2003b)						
KNWH0304	AD1384	AD1441	8.18	58	West Hele - King's Nympton - Devon (Groves 2005)						
TCKNHM1X	AD1372	AD1475	7.77	98	Tickenham Ct - Tickenham - Somerset (Bridge and Miles 2004)						
FORD	AD1286	AD1511	7.43	134	St Andrews Church - Ford - West Sussex (Bridge 2000)						
THEGREEN	AD1384	AD1503	7.35	120	The Green - Worplesdon - Surrey (Moir 2002)						
CHARL-GB	AD1330	AD1538	7.33	135	Greenings Farm Barn - Charlwood - Surrey (Moir 2004)						
HUBS04	AD1384	AD1532	7.30	129	2 Bridge Street - Hungerford - Berks (Moir 2011)						

 Table 2: Dating evidence for site chronology TROWB-FS against reference chronologies

KEY: **Bold** = indicates a composite reference chronology consisting of multiple site chronologies.

# Figure 3: Plot of site chronologies TROWB-FS (blue) and BROMHAM from Bayntun Chapel - Bromham - Wiltshire (black), which cross-match together with a *t*-value of 10.1



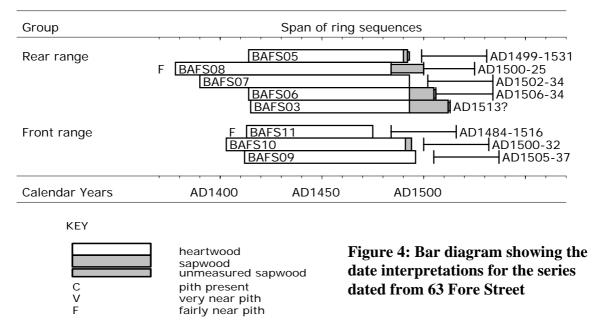
Note: The ring width (mm) is plotted on a (y axis) logarithmic scale using a common axis for both samples.

All the remaining undated series were individually compared against each other and a database of reference chronologies. Series BAFS01 and BAFS04 failed to cross-match and therefore both these series remain undated at this time.

# INTERPRETATION

#### **Felling Dates**

The sapwood allowance used to calculate the felling dates now discussed is presented in **Table 3**, and the bar diagram (see **Figure 4**) helps to demonstrate the findings visually.



The rear range of 63 Fore Street produces one probably precise felling date in AD 1513. This date is within the felling-date ranges of the four other samples dated from the rear range and together this provides good evidence to indicate that construction of the rear range occurred in AD 1513, or soon after. The felling-date ranges of the three samples taken from the front range are consistent with the felling date identified for the rear range. The high cross-matching between all the series dated (**Table 1**), the similar felling-date ranges, and the similarity of dimensions between the timbers from both the rear and front ranges, all suggest it is likely that the two ranges were originally built around the same time. While the front range has clearly been changed, the evidence presented here supports a theory that the timbers from the earlier front range have been re-used within its roof.

# Table 3: Summary of dendrochronological analysis

Sample	Timber and Position	Timber Conversion	Timber Dimensions (mm)	Rings	Sapwood	Average Growth Rate (mm/yr)	Sequence Date Range	Felling Date	Rings to Pith	Age Estimate
BAFS01	Rear range - tiebeam - truss 6	B2	200 x 200	73	16+¼B	2.27			15	
BAFS02	Rear range - west queen strut - truss 6	C2	160 x 160	30					15	
BAFS03	Rear range - west principal rafter - truss 6	C2	280 x 160	98	19+1+?B	1.51	AD1415-AD1512	c. AD1513	15	113
BAFS04	Rear range - post 6C	C2	0 x 0	92	+HS	1.75			5	
BAFS05	Rear range - post 5C	C2	280 x 430	79	2(+1)	2.52	AD1414-AD1492	AD1499-1531	15	94
BAFS06	Rear range - west purlin - bay 4	B2	280 x 130	92	12(+1)	1.32	AD1414-AD1505	AD1506-34	15	107
BAFS07	Rear range - west principal rafter - truss 5	B2	300 x 140	104	+HS	1.90	AD1390-AD1493	AD1502-34	15	119
BAFS08	Rear range - post 4C	?	0 x 0	107	+16	1.53	AD1378-AD1484	AD1500-25	10	104
BAFS09	Front range - east principal rafter - truss 2A to 2B	?	275 x 130	85	+HS	1.67	AD1412-AD1496	AD1505-37	15	100
BAFS10	Front range - west principal rafter - truss 3A to 3B	?	240 x 130	92	3	1.97	AD1403-AD1494	AD1500-32	15	107
BAFS11	Front range - east principal rafter - truss 3A to 3B	?	255 x 130	63	+HS	1.86	AD1413-AD1475	AD1484-1516	10	73

KEY		
+	= additional information not measured on the core	
(+)	= unmeasured heartwood rings at the beginning or end of the core	
HS	= heartwood/sapwood boundary	
?B	= probable bark	
1⁄4B	= spring bark	
½B	= summer bark	
Bw	= winter bark	
A2	= boxed heartwood & trimmed	
B2	= halved & trimmed	
C2	= quartered & trimmed	
E2	= tangential & trimmed	
Bold	= samples used in age estimate	

Note: Timber dimensions were generally taken at the core sample location and are not necessarily the maximum dimensions of the timber.

Page 15 of 22Report Ref. BAFS/03/13© 2013 Tree-Ring Services. All rights reserved. Not for commercial use, or unauthorised publication/distribution.

#### **Timber analysis**

There are insufficient available references chronologies in the immediate area of a similar date to indicate whether the dated timber came from a local source, although this is most likely the case.

All the timbers sampled were oak. Using the largest structural timbers (in this case posts), the average age of the source trees used in the construction is 104 years.

## CONCLUSIONS

Eight of the eleven samples taken from 63 Fore Street are matched together to form a 135year site chronology which spans AD 1378 to AD 1512. A probably precise felling date in AD 1513, together with compatible felling-date ranges from four other timbers, provides good evidence to indicate that construction of the rear range occurred in AD 1513, or soon after.

Three samples from re-used principal rafters in the front range are also dated. The similarity of the timbers' dimensions, high cross-matching between all the series dated, and the similarity of felling-date ranges between the rear and front range timbers suggest that the two ranges were originally built around the same time. While most the front range timbers have been lost during later remodelling, this analysis indicates it is likely that the timbers from the earlier front range were re-used in the current front range roof.

#### ACKNOWLEDGEMENTS

This analysis was commissioned by Artefact it Ltd (www.artefact-it.com)

#### REFERENCES

Alcock, NW, Barley, MW, Dixon, PW, and Meeson, RA, 1996 *Recording timber-framed buildings: an illustrated glossary*, York (CBA).

Baillie, M G L, 1982 Tree-ring dating and archaeology, London (Croom-Helm).

Baillie, M G L and Pilcher, J R, 1973 A simple cross-dating program for tree-ring research, *Tree-ring Bulletin*, **33**, 7-14.

Bridge, M C, 1988 The dendrochronological dating of buildings in southern England, *Med Archaeol*, **32**, 166-74.

Bridge, M C, 2000 *Tree-ring analysis of oak timbers from St Andrew's Church, Ford, West Sussex,* English Heritage, Centre for Archaeol Rep, **27/2000** 

Bridge, M C, 2002 *Tree-ring analysis of timbers Muchelney Abbey, Muchelney, near Langport, Somerset*, English Heritage, Centre for Archaeol Rep, **114/2002** 

Bridge, M C and Miles, D H, 2004 *Tree-ring analysis of timbers from Tickenham Court, Church Lane, Tickenham, Near Nailsea, Somerset*, English Heritage, Centre for Archaeol Rep, **45/2004** 

Brunskill, R W, 2000 Vernacular Architecture: an illustrated handbook, London (Faber and Faber).

English Heritage, 2001 *Timber Dendrochronology of Roof Timbers at Lincoln Cathedral*, London (James & James (Science Publishers) Ltd).

Groves, C, 2005 *Dendrochronological Research in Devon: Phase 1*, English Heritage, Centre for Archaeol Rep, **56/2005** 

Haddon-Reece, D, Miles, D H, and Munby, J T, 1990 List 38 - Tree-Ring Dates from the Ancient Monuments Laboratory, HBMC, *Vernacular Architect*, **21**, 46-50.

Harris, R, 1978 Discovering timber-framed buildings, Princess Risborough (Shire Publications).

Hillam, J, 1998 *Dendrochronology: Guidelines on producing and interpreting dendrochronological dates*, London (English Heritage).

Hillam, J, Morgan, R A, and Tyers, I, 1987 Sapwood estimates and the dating of short ring sequences, in *Applications of tree-ring studies: current research in dendrochronology and related areas* (ed R G W Ward), BAR Int Ser, **S333**, 165-85.

Howard, R E, ., and Arnold, A J, 2008 *Church of St Nicholas, Bromham, Wiltshire: Tree-Ring Analysis of Timbers from the Roof of the Beauchamp or 'Bayntun' Chapel*, English Heritage, Centre for Archaeol Rep, **37/2008** 

Miles, D H, 1997 The interpretation, presentation, and use of tree-ring dates, *Vernacular Architect*, **28**, 40-56.

Mills, C M, 1988 Dendrochronology: the long and short of it, in *Science and archaeology* (eds E A Slater, and J O Tate), Glasgow, BAR Int Ser, **196**, 549-65.

Moir, A K, 2002 Dendrochronological analysis of timbers from The Green, Perry Hill, Worplesdon, Surrey, England, Tree-Ring Services, Dendro Rep, **TGPH/35/02** 

Moir, A K, 2003a *Dendrochronological analysis of oak timbers from Temple Elfande, Capel, Surrey, England*, Tree-Ring Services, Dendro Rep, **CATE/28/03** 

#### Dendrochronological Report: 63 Fore Street, Trowbridge, Wiltshire

Moir, A K, 2003b Dendrochronological analysis of oak timbers from the Church of St Peter, Newdigate, Surrey, England, Tree-Ring Services, Dendro Rep, NDNX/29/03

Moir, A K, 2004 Dendrochronological analysis of oak timbers from Greenings Farm Barn, Charlwood, Surrey, England, Tree-Ring Services, Dendro Rep, CHGB/07/04

Moir, A K, 2011 Dendrochronological analysis of oak timbers from 2 Bridge Street, Hungerford, Berkshire, England., Tree-Ring Services, Dendro Rep, HUBS/01/11

Pearson, S, 1994 The Medieval Houses of Kent, An Historical Analysis, London (RCHME).

Rackham, O, 1990 Trees and woodland in the British Landscape, London (J M Dent & Sons Ltd).

Roberts, E, 2003 *Hampshire Houses 1250 - 1700: Their dating & Development*, (Hampshire County Council).

Rogers, K, 1984 The Book of Trowbridge, Buckingham (Barracuda Books Ltd).

Tyers, I, 1998 Tree-ring analysis and wood identification on timbers excavated on the Magistrates Court Site, Kingston upon Hull, East Yorkshire, ARCUS Rep, **410** 

Tyers, I, 1999 Dendro for Windows Program Guide 2nd Edition, ARCUS Rep, 500

#### © 2013 Tree-Ring Services. All rights reserved

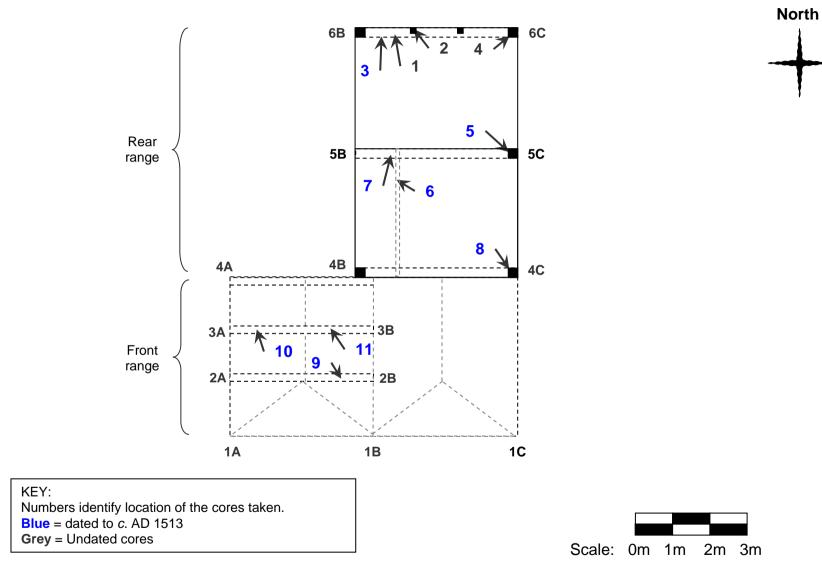
#### Copyright

Tree-Ring Services shall retain copyright of any commissioned reports, under the Copyright, Designs and Patents Act 1988 with all rights reserved, excepting that it hereby provides an exclusive licence to Artefact it Ltd to copy and distribute this document for private and non-commercial use. No PDF copies may be made accessible via the internet. Hard copies of this report can be purchased from www.tree-ring.co.uk. No part of this publication may be reproduced in a retrieval system, or transmitted in any form or by any means, electronic, mechanical, photocopying, recording or otherwise, without the prior written permission of Tree-Ring Services. This publication may not be reviewed for any publication, whether in hard copy or electronic form, without the copyright holder's prior permission.

#### Liability Disclaimer

No responsibility is assumed by Tree-Ring Services for any injury and/or damage to persons or property from any use or operation of any methods, instructions, results or ideas contained in the material herein. To the maximum extent permitted by applicable laws, Tree-Ring Services disclaims any and all liability for special, incidental, indirect or consequential damages whatsoever arising out of the use of information contained in the material herein, even if Tree-Ring Services has been advised of the possibility of such damages. The entire risk as to the use of the information herein is assumed by the user.

# APPENDIX I: Approximated plan of 63 Fore Street



Page 19 of 22Report Ref. BAFS/03/13© 2013 Tree-Ring Services. All rights reserved. Not for commercial use, or unauthorised publication/distribution.

# APPENDIX II: Raw ring-width data

Ring widths (0.01mm), starting with innermost measured ring

BAFS 198 258 284 290 304 187 215 258	501 294 308 278 184 184 186 126 295	268 269 172 197 120 202 193 260	264 219 248 142 146 243 253	232 284 307 147 167 188 280	287 245 240 174 145 179 231	243 207 208 220 135 209 216	320 192 196 190 200 236 223	246 244 255 217 139 313 268	300 207 226 243 165 350 224
BAFS 283 184 107 153 130 168 176 155 151 94	503 217 128 114 106 155 166 133 164 215 137	282 136 129 120 139 128 128 153 170 102	309 162 102 123 171 106 115 134 146 107	228 161 86 146 213 128 128 140 167 117	210 125 111 148 186 148 167 132 145 99	188 174 155 164 161 136 194 134 129 125	206 173 176 114 157 138 122 122 119 114	233 150 162 123 185 176 109 141 151	226 99 119 148 127 177 154 125 120
BAFS 544 143 209 142 132 263 179 72 159 149	504 404 54 124 199 238 269 206 90 237 140	229 42 110 229 218 175 129 119 200	321 54 181 187 192 152 127 213 140	377 67 163 134 147 119 227 183 100	445 86 138 136 144 125 138 158 161	342 127 79 164 149 151 161 140 178	283 124 140 225 165 111 173 103 208	262 169 186 148 208 110 90 124 226	200 177 190 98 326 133 76 161 182
BAFS 194 329 229 174 206 136 503 148	505 151 123 157 123 177 135 668 160	93 164 271 166 178 227 215 216	157 244 264 114 242 310 198 213	131 400 252 94 135 332 189 229	66 314 270 320 235 267 266 425	146 236 127 273 356 655 255 457	215 325 309 400 200 507 337 189	186 360 159 260 183 603 317 153	283 300 186 233 272 404 196
BAFS 188 196 91 135 119 108 99 126 92 84	506 161 114 142 151 115 128 93 76 107 64	141 101 179 102 117 134 73 110 152	192 150 178 153 187 108 118 112 107	211 169 121 156 216 154 92 113 86	140 125 98 136 236 100 103 86 112	186 108 166 117 202 122 122 112 107 140	217 183 247 113 119 100 132 100 81	164 229 154 104 124 110 79 99 73	203 122 194 107 176 90 78 90 117

BAFS 576 383 200 206 135 113 168 107 125 198 245	507 535 610 154 169 120 142 145 95 96 252 163	345 328 97 149 250 151 138 89 130 194 148	316 282 134 249 161 131 147 125 149 171 233	282 311 132 192 139 125 124 91 140 156	490 168 183 118 130 133 105 117 181 185	574 376 108 88 107 106 80 106 170 264	311 294 162 59 156 133 108 118 90 163	493 298 142 134 142 118 100 95 90 210	425 276 112 134 121 114 93 111 148 230
BAFS 312 325 240 147 96 118 82 81 146 169 135	508 379 291 270 170 80 96 63 98 111 128 144	356 298 223 91 63 87 91 142 126 175	316 269 267 95 113 91 102 100 94 100 176	394 272 118 107 103 114 86 70 123 152 87	317 262 199 115 159 84 77 93 138 152 92	219 225 219 157 140 76 70 96 87 143 142	287 269 140 119 121 76 60 107 129 126	416 278 235 105 91 74 48 89 89 103	377 195 157 113 94 80 70 104 107 123
BAFS 408 150 308 130 63 164 156 198 125	509 345 160 154 138 127 176 171 145 143	303 154 115 120 108 116 141 250 151	226 143 142 103 106 160 185 151 142	171 116 124 66 115 190 137 179 332	140 174 139 85 119 146 250 223	164 223 118 85 174 215 157 222	141 163 84 163 234 163 152 225	191 135 112 134 210 236 133 188	174 301 180 107 140 139 204 150
BAFS 356 231 284 159 206 175 162 138 177 257		302 264 194 174 127 147 178 152 213	321 359 127 131 138 133 169 149 223	302 351 137 182 144 147 163 142 220	315 419 167 162 148 143 154 162 218	348 206 190 134 212 167 147 180 227	209 330 160 137 175 154 172 184 212	234 234 166 178 190 123 142 215 196	266 212 200 133 158 171 145 164 186
BAFS 281 371 150 188 115 189 129	511 400 297 146 154 116 142 143	324 232 138 123 133 199 139	344 197 121 125 109 188	330 169 141 127 129 172	418 185 156 134 131 163	247 172 136 105 207 160	296 149 114 69 230 166	362 170 180 95 196 138	309 197 157 97 208 136

# APPENDIX III: Mean ring-width data

Title: 63 Fore Street - Trowbridge - Wiltshire [TROWB-FS] 8 timber mean Ring-width QUSP data of 135 years length Dated AD1378 to AD1512 Unit of Measurement 0.01mm Average ring width 197.25 Sensitivity 0.19

AD1378								312	379	356
	316	394	317	219	287	416	377	325	291	437
	402	308	289	253	379	426	253	366	347	303
AD1401	438	223	279	292	203	310	251	253	264	166
	161	219	221	234	213	192	215	236	152	207
	209	184	242	218	153	126	145	194	169	138
	191	228	160	131	133	140	158	141	124	120
	186	143	160	128	121	107	118	117	161	146
AD1451	164	125	140	133	127	122	146	152	187	198
	141	152	177	114	151	158	156	173	150	218
	169	196	176	186	215	140	149	134	160	174
	215	165	138	173	156	192	180	187	222	223
	155	138	172	140	133	233	138	116	139	142
AD1501	105 125	96 114	134	102	79	137	102	107	117	99